



Monthly Status Report

Reporting Period January 2024

1. Introduction

1.1 Project Overview

The Pattullo Bridge is a key connection between the communities of Surrey and New Westminster.

The new toll-free four-lane bridge will provide important improvements for everyone using the bridge, including people who are driving, cycling, or walking, as well as communities on either side of the bridge.

The new bridge will provide:

- A safer crossing for all bridge users with modern, wider lanes, separated by a centre median barrier
- Dedicated walking and cycling lanes, separated from traffic by a barrier on both sides of the bridge.
- Better connections to, from and near the bridge.

The new bridge is scheduled to open in 2024. The existing bridge will remain in use until the new bridge is open to traffic. Once the new bridge is open, the existing bridge will be removed. Additional information and updates about the Project can be found on the Project's website https://www.pattullobridgereplacement.ca.

1.2 Project Delivery

Transportation Investment Corporation (TI Corp), a provincial Crown corporation, is delivering and overseeing this \$1.377 billion Project. The Project is being delivered under B.C.'s Community Benefits Agreement and the Project workforce is being provided by B.C. Infrastructure Benefits Inc.

The Fraser Crossing Project Corporation (Contractor) has been selected to design and build the new bridge. The Province will own and maintain the new bridge when it is complete.

The Project represents a significant investment in multi-modal transportation mobility improvements and supports provincial and regional strategies, environmental objectives, and the economic development of transportation services in the region.

1.3 Project Goals

Measure specific data to confirm the following Project goals and objectives are being met in accordance with the Project's **Performance Measurement Plan:**

- 1. Provide a structurally sound bridge crossing to maintain a critical local and regional connection;
- 2. **Improve safety for all users** with modern lane widths, road curvature, centre median barrier and separated pedestrian and cycling lanes; and
- 3. Improve connectivity, reliability and modal choice while supporting environmental objectives.

The Project represents a significant investment in multi-modal transportation mobility improvements and supports provincial and regional strategies, environmental objectives, and the economic development of transportation services in the region.

2. Project Update

2.1 Project Dashboard

		Objectives	Project Status	Comments
	Scope	Project delivered within the approved scope.	•	The Project includes a new four-lane bridge, improved connections to, from and near the bridge and dedicated walking and cycling lanes and is on track to be delivered within the approved scope.
	Schedule	Project delivered within the approved schedule.	•	Schedule-related risks are being monitored. The Project has been subjected to significant challenges including supply chain issues. The Contractor is actively working to mitigate impacts.
Project Delivery	Budget	Project delivered within the approved budget of \$1.377 billion.	•	 Project spending for the month of January 2024 was \$31.2 million. Total Project spending to date is \$852.6 million. Budget related risks and issues, including inflationary and schedule pressures, are being monitored. The Project is currently within budget.
	Safety	Ensure that Project work is performed safely and in compliance with all applicable safety regulations, and in accordance with government policy.	•	 Monitored the implementation of the health and safety program and provided on-site monitoring. There have been 6 lost time injuries on the Project to date. Lost Time Injury Frequency Rate (LTIFR) for the Project is 0.58 which is less than the WorkSafeBC 2022 rate of 1.7* for heavy construction (Bridge, Overpass, or Viaduct Construction or Repair). * Injury rate data reflects Large Employer 100+ Person Years employer size.
	Quality	Implement an effective Quality Management System.	•	Continued monitoring the structural steel fabrication, including steel component testing. Continued to review quality record packages of fabricated components
	Environmental	Ensure our work is performed in an environmentally responsible manner.	•	 Continued discussions with the Contractor and Identified Indigenous Groups (IIGs) on environmental offsetting requirements for the existing bridge demolition Fisheries Act Authorization (FAA). Continued discussions between the Contractor, Project, and environmental regulators on environmental performance and permitting.
	Archaeology	Ensure the work is performed in a manner that meets the standards of the Heritage Conservation Act.	•	Continued to progress the archaeological field program in collaboration with Indigenous Groups.

Design and Construction

Provide design and technical oversight, coordinate and manage activities on site and conduct compliance reviews.



- Continued to closely monitor final design progress.
- Continued S1 tower segments, advanced upper cross beam post tensioning.
- Completed pier table bolting on lower cross beam, and prepared to erect first starter deck panels.
- Continued in-river timber piling soil densification.
- Continued N1 pier column construction.
- Continued preparation and temporary works for girder erection activities in New Westminster.
- Continued south approach girder erection in Surrey.
- Continued substructure works at various pier locations Project-wide.
- Continued to advance the Old Yale Overpass and approach embankments.
- Continued precast panel fabrication for main bridge.
- Continued monitoring structural steel fabrication and shipments.
- Ongoing daily site monitoring and reporting.

		Objectives	Project Status	Comments
	Community Benefits	Work collaboratively with BC Infrastructure Benefits Inc. (BCIB) to successfully implement the Community Benefits Agreement (CBA).	•	 Ongoing coordination and collaboration with BCIB to implement the CBA. Discussions regarding current and future Project workforce requirements continued to progress.
ers	Indigenous Groups	Continue to build and maintain a positive collaborative working relationship.		 Continued to engage with the IIGs in relation to Project permitting, habitat offsetting planning, bridge demolition planning, Project participation, and opportunities. Continued consultation on mitigation measures, in accordance with permit conditions of the Environmental Assessment Certificate (EAC) and the Vancouver Fraser Port Authority's Project and Environmental Review (PER) Project permit.
Partners/Stakeholders	Third Parties	Continue to build and maintain positive relationships and secure agreements with Project partners and other third parties.	•	 Working closely with municipalities on traffic management, roadway conditions and construction activities. Continued handover/transfer agreement discussions regarding the existing bridge with TransLink. Working closely with utilities and railway companies on design and construction activities and obtaining required permits.
- a	Public and Stakeholder Engagement	Continue to build and maintain positive relationships with the community and other stakeholders.		 Continued engagement with local businesses, stakeholders, residents, and the public. Ongoing website and social media updates.

Status	Description
	Managing critical issues, negotiating resolution; action required immediately

0	Managing some issues, negotiating resolution; action required in the near term
	Managing day to day operations

3. Project Documents and Achievements to Date

	Project Planning and Development	 Completion of three phases of public consultation (2013-2016) Executed Design-Build-Finance Agreement (February 2020) Project Overview Report (May 2020) Project Report (July 2020)
Project Delivery	Environmental	 Environmental Assessment Certificate (EAC) (April 2019) Port and Environmental Review (PER) Permit (May 2019) Canadian Navigable Waters Act Approval (November 2020) Water Sustainability Act (WSA) Change Approval (November 2020) Water Sustainability Act Short Term Use Approval (December 2020) Fisheries Act Authorization (February 2021)
Proj	Community Benefits	 Community Benefits Agreement (July 2018) BCIB Health and Safety Program (May 2019) BCIB-AIRCC Enabling Agreement Executed (July 2019) Project Definition: Pattullo Bridge Replacement Project (July 2019) BCIB-Contractor Agreement Executed (February 2020) BCIB-Subcontractor Agreement Executed (February 2020)
Partners/Stakeholders	Third Parties	 CN Master Agreement (May 2019) City of Surrey Municipal Agreement (September 2019) City of New Westminster Municipal Agreement (September 2019) Metro Vancouver Accommodation Agreement (December 2019) Construction and land licenses acquired from Vancouver Fraser Port Authority (VFPA); VFPA demolition license finalized (December 2019) CP Grade Separation Construction Agreement (January 2020) Shaw Telecommunications Facilities Relocation Agreement (March 2020) Zayo Telecommunications Facilities Relocation Agreement (March 2020) CP Overpass Crossing and Maintenance Agreement (December 2020) TransLink Consent Agreement for in-river works (December 2020) MOTI-FortisBC Energy Inc. Pipeline Removal Agreement (February 2023) MOTI-TransLink Pattullo Bridge Decommissioning Agreement (May 2023)

4. Monthly Highlights and Three Month Lookahead

4.1 Safety

Scope:	• Establish Occupational Health and Safety (OH&S) Project delivery objectives and performance
	measures.
	Manage Project OH&S activities.
	Monitor relevant OH&S performance metrics.
	 Ensure the Project complies with relevant WorkSafeBC regulations and government requirements.
Monthly	Continued to receive health and safety updates and incident reports from BCIB and the
Highlights:	Contractor.
	 18 incidents were documented in the health and safety log for the month. None of the
	incidents resulted in a Lost Time Injury.
	 Lost Time Injury Frequency Rate (LTIFR) for the Project is 0.58 which is less than the
	WorkSafeBC 2022 rate of 1.7* for heavy construction (Bridge, Overpass, or Viaduct
	Construction or Repair).
	* Injury rate data reflects Large Employer 100+ Person Years employer size.
Three Month	Update Safe Work plans and Safe Job procedures as required.
Lookahead:	 Continue to deliver training on the Job Hazard Assessment and Risk Mitigation Plan.
	Conduct OH&S audits as and when required.

4.2 Quality

Scope:	 Establish quality management Project objectives and performance measures. Manage Project quality management activities. Monitor relevant quality management performance metrics.
Monthly Highlights:	 Continued review and discussion on quality records for the Project. Continued structural steel fabrication activities, including auditing and steel and weld testing. 16 Non-conformity Reports (NCRs) were initiated in the month related to concrete works, pre-cast deck panels manufacture, environmental, traffic management and bearings. One (1) NCR has resulted from the Province's Traffic Audit. To date there have been a total of 424 NCRs (61 open and pending, 1 void, and 362 closed). The established Project quality control programs continued to review testing results and identify any steel and structural component fabrication contractual non-compliances for remediation/resolution.
Three Month Lookahead:	 Continue steel fabrication quality monitoring, surveillance auditing, and initiate inspections and tests as required. Continue review of the Contractor's Inspection and Test Plans and associated records. Continue review of quality-related submittals.

4.3 Environmental

Scope:

- Manage follow-up and compliance actions required under the Environmental Assessment Certificate (EAC) and the Port's Project and Environmental Review (PER) permit as well as other necessary environmental permits.
- Liaise with regulators on matters related to EAC and PER permit conditions and commitments made through the environmental assessment process and Management Plans.
- Oversee outstanding environmental permits, permit amendments and associated environmental studies, monitoring, and compliance processes for existing bridge demolition.
- Supporting consultation on permit related matters including Project offsetting.

Monthly Highlights:

- Ongoing conversations between the Contractor, Province, and environmental regulators on the Project's environmental requirements.
- Furthered Cumberland Point assessments and initiated recurring meetings with Metro Vancouver to support anticipated Project offsetting requirements.
- 95 environmental non-compliances were reported for the month of January by the Independent Environmental Monitor (IEM) in relation to spill prevention, hazardous materials management, non-hazardous waste management, and surface water and erosion and sediment control. The majority of the non-compliances were minor, and spills were cleaned up appropriately.
- VFPA requested a meeting regarding two spills related to works in the Fraser River in
 January with the Project Team and the Contractor. A meeting will be scheduled between
 the Project Team, the Contractor and VFPA in the coming weeks.
- Reviewed Fisheries Act Authorization for Demolition component plans and provided responses back to the Contractor.

Three Month Lookahead:

- Continue to liaise with regulators on follow-up actions and commitments arising from the required Project permits and approvals.
- Continue working with the Contractor and environmental regulators to ensure the Project's
 permitting requirements are met, including increasing environmental oversight and
 auditing, enhancing training for workers, and adding additional environmental compliance
 personnel and auditing specialists.
- Continue to develop offsetting concept design and function at the qiqéyt and Cumberland Point sites along with reviewing technical data at the Cumberland site.
- Securing a long-term access agreement with Metro Vancouver for the Cumberland Point site in New Westminster.
- Review EAC Amendment for additional lands to support bridge demolition as well as the Demolition Environmental Management Plan and other Environmental Management Plans and permitting updates.
- Complete the review of the FAA application and send the application to First Nations for review and comment.
- Progress Project lands amendment with EAO for bridge demolition and other minor scopes of work outside of the Certified Project Area.
- Continue to support consultation efforts for existing bridge demolition, FAA, and Project offsetting.

4.4 Archaeology

Scope:	 Managing, directing, and undertaking all archaeological work, including Archaeology Impact Assessment (AIA), Systematic Data Recovery (SDR), and archaeological monitoring in consultation with Indigenous Groups.
Monthly Highlights:	 Ongoing archeological monitoring across Project sites in both New Westminster and Surrey. Continued monitoring for utility works along Agnes, McBride, and Columbia streets in New Westminster, and along Highway 17 in Surrey. Continued monitoring across Project sites in both New Westminster and Surrey.
Three Month Lookahead:	 Continue archaeological monitoring and archaeological investigations as required. Continue to liaise with regulators on follow-up actions and commitments from required Project permits and approvals. Finalize preparations for the existing bridge demolition AIA. Plan archaeological support for habitat offsetting.

4.5 Design and Construction

Scope:	 Travel demand forecasting, traffic operations modelling, traffic data collection, and other related engineering services in support of the Project. Review the final bridge design including roadways, associated structures, drainage, and utilities. Compliance reviews during construction. Provide oversight of Contractor on-site activities throughout the Project's lifecycle. Management of the Project's schedule, scope, and progress.
Monthly Highlights:	 Continued progress on the remaining final design drawings and Issued For Construction (IFC) drawings. Advanced S1 tower with stay anchor box install; 28 of 33 segments complete on both east and west legs. Upper cross beam stage 1 post tensioning grouting and stage 2 post tensioning stressing completed. Completed pier table bolting on lower cross beam, and prepared to erect first starter deck panels. Continued S2 timber pile soil densification. Continued N1 pier column construction. Advanced substructure works for on-land piers S3, SR1, SR3, and SR4 in Surrey. Advanced on-land MUP pier substructure works in New Westminster and Surrey. Continued south approach girder installation from S4 to temporary support tower and poured temporary support tower foundations for end span girder erection of S2 to S3. Continued temporary support tower assembly on Front Street for north approach girder erection. Continued Old Yale Road Overpass and approach embankment construction, and prepared for Phase 1 girder erection in February. Continued precast deck panel fabrication for main bridge.
Three Month	Complete monthly riverbed monitoring surveys.
Lookahead:	Continue reviewing final design packages.

- Continue site monitoring at piers and other locations in New Westminster and Surrey.
- Continue monitoring main bridge construction.
- Continue monitoring N1 pier column construction, and preparation for pier cap construction.
- Continue monitoring structural steel girder erection on south approach and start of structural steel girder erection on north approach.
- Continue monitoring Old Yale Overpass and approach embankment Phase 1 construction and preparation for Highway 17 traffic detour shifts required for Phase 2 construction.
- Continue monitoring off-site precast panel fabrication activities for the main bridge.
- Start monitoring off-site precast panel fabrication activities for north and south approaches.
- Begin detailed landscaping plan for the Project.

4.6 Indigenous Groups

Scope:	 Consultation and engagement with the Identified Indigenous Groups (IIGs) as set out in the EAC.
	 Engagement with Indigenous Groups on Project opportunities and benefits including Project agreements and contracting opportunities.
Monthly Highlights:	 Facilitation of working group meetings with IIGs. Continued to progress Indigenous Art and Cultural Recognition (IACR) opportunities through a phased approach.
Three Month Lookahead:	 Continue meetings with IIGs on archaeology, habitat offsetting and bridge demolition planning. Continue meetings with the Indigenous Marine Users Working Group.

4.7 Third Parties

Scope:	 Engage with municipalities (cities of New Westminster and Surrey) for the Project implementation phase. Municipal Agreements. Railway Construction and Crossing Agreements. Utility Agreements. TransLink Agreement.
Monthly Highlights:	 Continued meeting biweekly with both the City of Surrey and the City of New Westminster and continued to work closely with both cities on design and construction coordination and traffic management activities. Continued working closely with utilities and railway companies on design and construction activities. Continued coordination with CN Rail, Canadian Pacific Kansas City (CPKC), and Metro Vancouver for pier N1 to pier N2 girder erection, and with CN for main bridge girder erection over CN Rail Bridge swing span, and over CN Trestle between piers S5 and S6 on south approach. Continued coordination with Southern Railway of British Columbia to execute crossing agreements along the new south exit ramp, Highway 17, and Bridge Road corridor. The Contractor initiated the design for repairing the riprap at pier 5 of the CN Rail Bridge, in coordination with CN and the Province.
Three Month	Continue to engage with municipalities on the Project's design and construction plans.
Lookahead:	Continue to work with railways to finalize agreements.

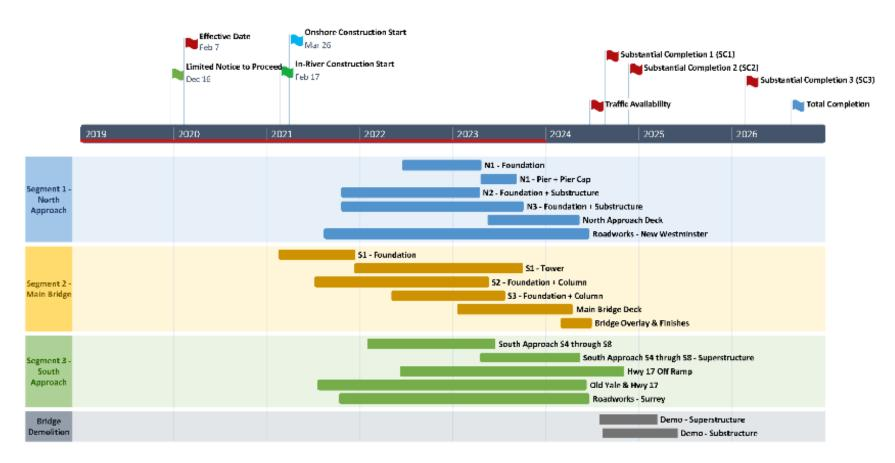
• Complete the design for Rail Bridge Pier 5 riprap repair.

4.8 Public and Stakeholder Engagement

Scope:	Manage ongoing public and stakeholder communications and engagement.
Monthly Highlights:	 Continued to provide updates regarding Project work including notification distribution to residents, businesses, and stakeholders. Notifications are posted to the website, emailed to local resident and business associations, and sent to the email subscription list. Communicated a number of traffic pattern changes, including upcoming overnight closures of Highway 17 in Surrey and the upcoming Front Street closure in New
	 Westminster. Continued outreach regarding upcoming construction activities and traffic pattern changes in New Westminster; met with the Traffic Advisory Committee, resident and stakeholder groups, and local businesses regarding the upcoming Front Street and Columbia Street closures.
Three Month Lookahead:	 Ongoing engagement with the public, residents, businesses and key stakeholders in New Westminster and Surrey regarding upcoming construction work and traffic pattern changes.
	 Continue regular outreach with resident groups, business associations, the Traffic Advisory Committee, active transportation groups and the Woodlands Working Group. Continue to provide Project construction activity updates via social media platforms.
	Distribute construction notifications and respond to public inquiries.

5. Schedule

The following schedule depicts the contractual deliverables, milestones and associated dates and timelines for the implementation phase of the Project.



6. Project Photos




Figure 1 – Aerial of ongoing main bridge tower and pier table construction




Figure 2 – Aerial of ongoing girder erection between piers S4 and S5



Figure 3 – Ongoing construction of Pier N1 columns



Figure 4 – Ongoing construction of SR4 pier cap