



# **Monthly Status Report**

Reporting Period December 2022

#### 1. Introduction

#### **1.1 Project Overview**

The Pattullo Bridge is a key connection between the communities of Surrey and New Westminster.

The new toll-free four-lane bridge will provide important improvements for everyone using the bridge, including people who are driving, cycling, or walking, as well as communities on either side of the bridge.

The new bridge will provide:

- A safer crossing for all bridge users with modern, wider lanes, separated by a centre median barrier
- Dedicated walking and cycling lanes, separated from traffic by a barrier on both sides of the bridge
- Better connections to, from and near the bridge

The new bridge is scheduled to open in 2024. The existing bridge will remain in use until the new bridge is open to traffic. Once the new bridge is open, the existing bridge will be removed.

Additional information and updates about the Project can be found on the Project's website <u>https://www.pattullobridgereplacement.ca</u>.

#### **1.2 Project Delivery**

Transportation Investment Corporation (TI Corp), a provincial Crown corporation, is delivering and overseeing this \$1.377 billion Project. The Project is being delivered under B.C.'s Community Benefits Agreement and the Project workforce is being provided by B.C. Infrastructure Benefits Inc.

The Fraser Crossing Project Corporation (Contractor) has been selected to design and build the new bridge. The Province will own and maintain the new bridge when complete.

The Project represents a significant investment in multi-modal transportation mobility improvements and supports provincial and regional strategies, environmental objectives, and the economic development of transportation services in the region.

#### 1.3 Project Goals

Measure specific data to confirm the following Project goals and objectives are being met in accordance with the Project's **Performance Measurement Plan:** 

- 1. Provide a structurally sound bridge crossing to maintain a critical local and regional connection;
- 2. **Improve safety for all users** with modern lane widths, road curvature, centre median barrier and separated pedestrian and cycling lanes; and
- 3. Improve connectivity, reliability and modal choice while supporting environmental objectives.

The Project represents a significant investment in multi-modal transportation mobility improvements and supports provincial and regional strategies, environmental objectives, and the economic development of transportation services in the region.

## 2. Project Update

#### 2.1 Project Dashboard

		Objectives	<b>Project Status</b>	Comments
	Scope	Project delivered within the approved scope.		<ul> <li>The Project includes a new four-lane bridge, improved connections to, from and near the bridge and dedicated walking and cycling lanes and is on track to be delivered within the approved scope.</li> </ul>
	Schedule	Project delivered within the approved schedule.	•	<ul> <li>Schedule related risks and issues are being monitored. The new bridge remains on track to open in 2024.</li> </ul>
	Budget	Project delivered within the approved budget of \$1.377 billion.		<ul> <li>Project spending for the month of December 2022 was \$8.9 million.</li> <li>Total Project spending to date is \$637.9 million; the Project is forecast to be delivered within budget.</li> </ul>
Project Delivery	Safety	Ensure that Project work is performed safely and in compliance with all applicable safety regulations, and in accordance with government policy.		<ul> <li>The health and safety plan for the Project work is in place. The plan includes specific COVID-19 protocols.</li> <li>Lost Time Injury Frequency Rate (LTIFR) for the Project is 0.9 The average Injury Rate for Bridge, Overpass, or Viaduct Construction or Repair from 2021 is 1.2 per <u>WorkSafeBC</u>.</li> </ul>
	Quality	Implement an effective Quality Management System.		<ul> <li>Continued monitoring the Structural Steel fabrication, including steel component testing.</li> </ul>
	Environmental	Ensure our work is performed in an environmentally responsible manner.	•	<ul> <li>Continued discussions with the Contractor on environmental offsetting requirements for the Existing Bridge Demolition Fisheries Act Authorization (FAA).</li> </ul>
	Archaeology	Ensure the work is performed in a manner that meets the standards of the Heritage Conservation Act.		<ul> <li>Continued to progress the archaeological field program in collaboration with Indigenous groups.</li> </ul>
	Design and Construction	Provide design and technical oversight, coordinate and manage activities on site and conduct compliance reviews.	•	<ul> <li>Work in-river on the Pier S1 tower and Pier N1 foundation continued.</li> <li>Work on-land at Piers S2, S3, S4, S5, S6, S7, S8, N2, and N3 continued.</li> </ul>

		Objectives	<b>Project Status</b>	Comments
	Community Benefits	Work collaboratively with BC Infrastructure Benefits Inc. (BCIB) to successfully implement the Community Benefits Agreement (CBA).	•	<ul> <li>Ongoing coordination and collaboration with BCIB to implement the CBA and meet workforce requirements.</li> </ul>
v	Indigenous Groups	Continue to build and maintain a positive collaborative working relationship.	•	<ul> <li>Continued to engage with the Identified Indigenous Groups in relation to Project permitting and opportunities.</li> </ul>
Partners/Stakeholders	Third Parties	Continue to build and maintain positive relationships and secure agreements with Project partners and other third parties.	•	<ul> <li>Continued handover/transfer agreement discussions regarding the existing bridge with TransLink.</li> <li>Continued agreement discussions with TELUS and railway companies.</li> </ul>
Partn	Public and Stakeholder Engagement	Continue to build and maintain positive relationships with the community and other stakeholders.		- Continued engagement with the Woodlands Working Group.

Status	Description	
	Managing critical issues, negotiating resolution; action required immediately	
•	Managing some issues, negotiating resolution; action required in the near term	
	Stay the Course – no action required	

## 3. Project Documents and Achievements to Date

	Project Planning and Development	<ul> <li>Completion of three phases of public consultation (2013-2016)</li> <li>Executed Design-Build-Finance Agreement (February 2020)</li> <li>Project Overview Report (May 2020)</li> <li>Project Report (July 2020)</li> </ul>
Project Delivery	Environmental	<ul> <li>EAO Environmental Assessment Certificate (EAC) (April 2019)</li> <li>Port and Environmental Review (PER) Permit (May 2019)</li> <li>Canadian Navigable Waters Act Approval (November 2020)</li> <li>Water Sustainability Act (WSA) Change Approval (November 2020)</li> <li>Water Sustainability Act Short Term Use Approval (December 2020)</li> <li>Fisheries Act Authorization (February 2021)</li> </ul>
	Community Benefits	<ul> <li>Community Benefits Agreement (July 2018)</li> <li>BCIB Health and Safety Program (May 2019)</li> <li>BCIB-AIRCC Enabling Agreement Executed (May 2019)</li> <li>BCIB-Contractor Agreement Executed (February 2020)</li> <li>BCIB-Subcontractor Agreement Executed (February 2020)</li> </ul>
Partners/Stakeholders	Third Parties	<ul> <li>CN Master Agreement (May 2019)</li> <li>City of Surrey Municipal Agreement (September 2019)</li> <li>City of New Westminster Municipal Agreement (September 2019)</li> <li>Metro Vancouver Accommodation Agreement (December 2019)</li> <li>Construction and land licenses acquired from Vancouver Fraser Port Authority (VFPA); VFPA demolition license finalized (December 2019)</li> <li>CP Grade Separation Construction Agreement (January 2020)</li> <li>Shaw Telecommunications Facilities Relocation Agreement (March 2020)</li> <li>Zayo Telecommunications Facilities Relocation Agreement (March 2020)</li> <li>CP Overpass Crossing and Maintenance Agreement (December 2020)</li> <li>TransLink Consent Agreement for in-river works (December 2020)</li> </ul>

## 4. Monthly Highlights and Three Month Lookahead

#### 4.1 Safety

Scope:	<ul> <li>Establish Occupational Health and Safety (OH&amp;S) Project delivery objectives and performance measures.</li> <li>Manage Project OH&amp;S activities.</li> <li>Monitor relevant OH&amp;S performance metrics.</li> <li>Ensure the Project complies with relevant WorkSafeBC regulations and government requirements.</li> </ul>
Monthly Highlights:	<ul> <li>Continued to receive health and safety updates and incident reports from BCIB and the Contractor.</li> <li>16 incidents were documented in the health and safety log for the month. None of the incidents resulted in a Lost Time Injury. Lost Time Injury Frequency Rate for the Project is 0.9 which is below the 2021 WorkSafeBC average of 1.2 for <u>Bridge, Overpass, or Viaduct Construction or Repair.</u></li> </ul>
Three Month Lookahead:	<ul> <li>Update Safe Work Plans and Safe Job Procedures as required.</li> <li>Continue to deliver training on the Job Hazard Assessment and Risk Mitigation Plan.</li> <li>Conduct OH&amp;S audits as and when required.</li> </ul>

#### 4.2 Quality

Scope:	<ul> <li>Establish quality management Project objectives and performance measures.</li> <li>Manage Project quality management activities.</li> <li>Monitor relevant quality management performance metrics.</li> </ul>
Monthly Highlights:	<ul> <li>Continued structural steel fabrication activities, including auditing and steel testing.</li> <li>16 new Non-Compliance Reports (NCR) were generated in the month. The established Project Quality Control programs continue to review testing results and identify any steel and structural component fabrication contractual non-compliances for remediation/resolution.</li> </ul>
Three Month Lookahead:	<ul> <li>Continue steel fabrication quality monitoring, and surveillance auditing and initiate inspections as required.</li> <li>Ongoing review of the contractor's Inspection and Test Plans.</li> <li>Ongoing review of quality-related submittals.</li> </ul>

#### 4.3 Environmental

Scope:	- Manage follow-up and compliance actions required under the Environmental Assessment
·	Certificate (EAC) and the Port and Environmental Review (PER) permit.

	<ul> <li>Liaise with regulators on matters related to EAC and PER permit conditions and commitments made through the environmental assessment process.</li> <li>Oversee outstanding environmental permits and associated environmental studies, monitoring, and compliance processes.</li> <li>Support the Technical Heritage Committee and archaeology investigation program.</li> </ul>
Monthly Highlights:	<ul> <li>Conversations between the Contractor, Province and environmental regulators on the Project's environmental requirements have continued in the month.</li> <li>Continued discussions with the Contractor on environmental offsetting requirements for the Existing Bridge Demolition FAA.</li> <li>31 Environmental Incident Reports were issued in December. 30 of the incidents were in relation to small/minor on-land spills of hazardous substances and one (1) incident related to a reportable spill of hazardous substance to water. All spills were contained and remediated quickly and safely and no impacts to sensitive environmental receptors were observed.</li> </ul>
Three Month Lookahead:	<ul> <li>Continue to liaise with regulators on follow-up actions and commitments arising from the required Project permits and approvals.</li> <li>Continue working with the Contractor and third-party experts to monitor underwater noise during in-river works.</li> <li>Continue working with the Contractor and environmental regulators to ensure the Project's permitting requirements are met.</li> </ul>

#### 4.4 Archaeology

Scope:	<ul> <li>Managing, directing, and undertaking all archaeological work, including Archaeology Impact Assessment (AIA), Systematic Data Recovery (SDR), and archaeological monitoring.</li> <li>Support the Technical Heritage Committee (THC) and archaeology investigation program.</li> <li>Responding to chance archaeological or heritage finds.</li> </ul>
Monthly Highlights:	<ul> <li>Progressed archaeological material screening at the Tannery Road work site to near completion.</li> <li>Planning for the existing bridge demolition AIA, scheduled to start in summer 2023, is underway.</li> </ul>
Three Month Lookahead:	<ul> <li>Continue archaeological monitoring and archaeological investigations as required.</li> <li>Continue to liaise with regulators on follow-up actions and commitments from required Project permits and approvals.</li> <li>Finalize preparations for the existing bridge demolition AIA.</li> </ul>

### 4.5 Design and Construction

Sco	pe:	- Travel demand forecasting, traffic operations modelling, traffic data collection, and other
		related engineering services in support of the Project.

	<ul> <li>Review the final bridge design including roadways, associated structures, drainage, and utilities.</li> <li>Compliance reviews during construction.</li> <li>Provide oversight of Contractor on-site activities throughout the Project's lifecycle.</li> <li>Management of the Project's schedule, scope, and progress.</li> </ul>
Monthly Highlights:	<ul> <li>Received and reviewed multiple final design submissions including the Segment 3 retaining walls design, SRY Rail signal design, Segment 3 King George Boulevard road work design and the Metro Vancouver odour control facility building access design.</li> <li>As of the end of December, approximately 85% of the final design drawing packages have been received.</li> <li>Continued work in-river on the Pier S1 tower and Pier N1 foundation piling.</li> <li>Continued work on-land at Piers S2, S3, S4, S5, S6, S7, S8, N2, and N3.</li> <li>Continued daily site monitoring and reporting.</li> </ul>
Three Month Lookahead:	<ul> <li>Complete monthly riverbed monitoring surveys.</li> <li>Continue reviewing final Design packages.</li> <li>Complete in-river piling.</li> <li>Continue work at Pier locations in both Surrey and New Westminster, B.C.</li> </ul>

### 4.6 Indigenous Groups

Scope:	<ul> <li>Consultation and engagement with the Identified Indigenous Groups (IIGs) as set out in the EAC.</li> <li>Engagement with Indigenous groups on Project opportunities and benefits including Project agreements and contracting opportunities.</li> </ul>
Monthly Highlights:	<ul> <li>One THC meeting was held in December with Indigenous groups.</li> <li>9 out of 10 Project agreements signed with IIGs to-date.</li> <li>Art and artist selection for additional Indigenous Art and Cultural Recognition (IACR) opportunities continued as part of the Project's ongoing consultative efforts.</li> </ul>
Three Month Lookahead:	<ul> <li>Continue meetings with the THC.</li> <li>Continue meetings with the Indigenous Marine Users Group.</li> <li>Continue to facilitate meetings between Indigenous groups and the Project.</li> <li>Progress IACR opportunities including finalizing the art and artist selection.</li> </ul>

#### 4.7 Third Parties

Scope:	<ul> <li>Engage with Municipalities (City of New Westminster and City of Surrey) for the Project implementation phase.</li> <li>Municipal Agreements.</li> <li>Railway Construction and Crossing Agreements.</li> <li>Utility Agreements.</li> <li>TransLink Agreement.</li> </ul>
--------	--

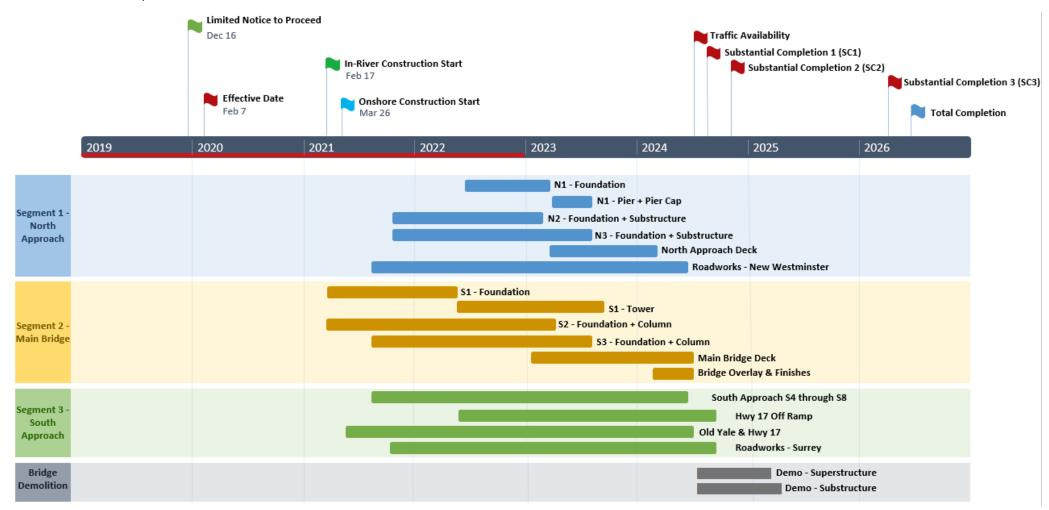
Monthly Highlights:	<ul> <li>Continued meeting weekly with City of Surrey and City of New Westminster.</li> <li>Coordinated comments from the municipalities back to the Contractor on specific aspects of the Project's design including those on urban integration, traffic management, utility design, roadway alignments, and roadway guide signs.</li> <li>Continued agreement discussions with TELUS and railway companies.</li> <li>Continued handover/transfer agreement discussions regarding the existing bridge with TransLink.</li> </ul>
Three Month Lookahead:	<ul> <li>Continue to engage with municipalities on the Project's design.</li> <li>Continue to work with railways, TELUS and TransLink to finalize agreements.</li> <li>Continue coordination with FortisBC regarding the Pattullo Gas Line Replacement.</li> </ul>

### 4.8 Public and Stakeholder Engagement

Scope:	- Manage ongoing public and stakeholder communications and engagement.	
Monthly Highlights:	<ul> <li>Continued engagement with the Woodlands Working Group to determine the form and content for interpretative panels which will be featured in the site of the former Woodlands institution at the McBride Boulevard-East Columbia Street intersection in New Westminster.</li> <li>Continued to provide communication updates regarding site activity work including notification distribution to residents, businesses, and stakeholders. Notifications are being posted to the website, emailed to local resident and business associations, and sent to the email subscription list.</li> <li>Provided responses and updates regarding planned construction activities, including planned road closures, and the Project's design to interested stakeholders.</li> </ul>	
Three Month Lookahead:	<ul> <li>Ongoing engagement with key stakeholders in New Westminster and Surrey regarding Project designs and scheduled construction activities.</li> <li>Ongoing management of Project communications, including incident response, enquiry response, Project information sheets and construction notices.</li> <li>Continue to provide Project construction activity information via social media platforms.</li> <li>Finalize the form and content of the interpretive panels placed at the site of the former Woodlands institution at the McBride Boulevard-East Columbia Street intersection in New Westminster.</li> </ul>	

#### 5. Schedule

The following schedule depicts deliverables, milestones and associated dates and timelines for the implementation phase of the Project, as well as anticipated construction timelines.



### 6. Project Photos





FIGURE 1 – TEMPORARY PEDESTRIAN BRIDGE ACROSS THE ROYAL AVENUE OVERPASS



FIGURE 2 – AERIAL OF THE NORTH APPROACH, LOOKING SOUTH

Pattullo Bridge Replacement Project Monthly Status Report | December 2022








FIGURE 3 – PIERS S2 (LEFT) AND S3 (RIGHT)