MCTS Western NAVWARN Issuing Desk

Website: nis.ccg-gcc.gc.ca

Phone: 250-627-3070

Email: <u>NAVWARN.MCTSPrinceRupert@innav.gc.ca</u>

Navigational Warning Request

Organization Name and Contact Number: Fraser River Pile and Dredge (GP) Inc.

Site Name and Contact Number:

FRPD – Jamie Longmuir – Senior Superintendent – <u>jlongmuir@frpd.com</u> – 604-841-5880 FRPD – Ken Shulz – Superintendent – <u>kschulz@frpd.com</u> – 604-209-1104 FRPD – Justin Pilgrim – Project Manager – <u>jpilgrim@frpd.com</u> – 604-818-8946 FRPD – Mike Logan – Senior Project Manager – <u>mlogan@frpd.com</u> – 604-617-1541 FRPD – Jordan Carriere – Health and Safety Manager – <u>jcarriere@frpd.com</u> – 779-887-3740 FRPD – Stephen Arogundade – Project Manager – <u>sarogundade@frpd.com</u> – 778-554-2660

Start Date and Time: December 23, 2022 – 00:01 **End Date and Time**: January 2, 2023 – 24:00 (Weekly issuance) *Or amended due to change in work activities*

Location of Activity:

Fraser River upstream of the New Westminster Rail Bridge approximate Latitude 49 12' 34", Longitude 122 53' 48". Pattullo Bridge Reconstruction.

Brief Description of Work:

Equipment Moored on Surrey Shore Side for Holiday Break. All outside of navigational channels or marine traffic zones.

No in-river works expected. Will update this NAVWARN if that changes.

N1 Pier Precast Shell Installed.

Hours of Operation:

NA

Vessels on Site:

D. Reid Marine Derrick GE6 Marine Derrick GE2 Marine Derrick

Various material barges required to undertake the scope of works, including but not limited to:

- FRPD Rupert, Ocean Hauler, Ocean Carrier. CTL 3.
- FRPD #7, PT 106

VHF Channel Monitored:

VHF channels to be monitored include:

- Channel 16 for the Canadian Coast Guard **Emergency**
- Channel 74 for marine traffic in the Fraser River.
- Channel 71 FRPD Crew(s) Working Channel
- Channel 69 Alternate FRPD Crew Working Channel

Special Requests or Additional Information:

Reference is made to the attached staging drawing for Dec 23 to Jan 2, 2023.

No restriction to the main downstream or upstream navigational channels.

NAV tug assist **will not** be available during the period of this NAVWARN. Available again when in-river works recommence.

Temporary Special Operating Procedures to be followed by Marine Traffic and Mariners.

Temporary Special Operating Procedures (TSOP's)	Notice (minutes)	Communications	Communication Sequencing and VHF Channels		
Pre-Call	60	Master Call Bridge Tender	Refer to Communications Flow Chart • VHF Channel 74 General Information		
			 VHF Working Channel 69 (Marine Contractor Marine Flagger) VHF Channel 16 Emergency Channel 		
ETA Call	20	Master Call Bridge Tender	Refer to Communications Flow Chart		
			VHF Channel 74 General Information		
			 VHF Working Channel 69 (Marine Contractor Marine Flagger) 		
			 VHF Channel 16 Emergency Channel 		

Reference made to the email sent to the NAVWARN group on 19 August 2021 regarding Catherwood Tug assist.

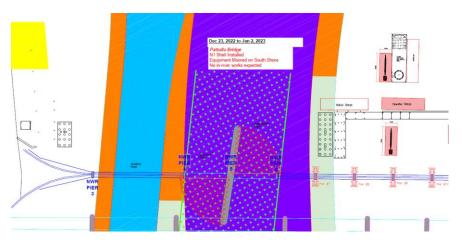




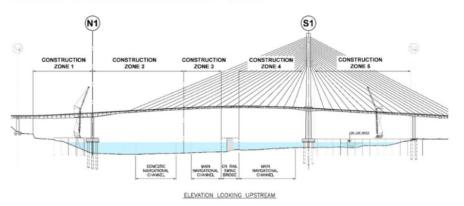


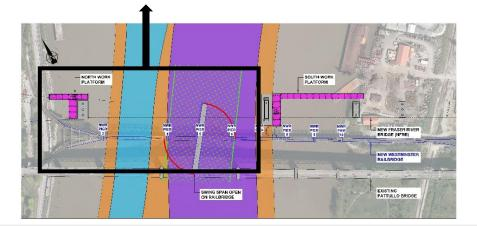
NAVWARN – December 23, 2022 to January 2, 2023

CONSTRUCTION ACTIVITIES PLANNED:



NAVIGATIONAL RESTRICTIONS:





Marine Construction Weekly Update								
Period of December 23, 2022 to January 2, 2023	Zone 1 Pier N1 to New Westminster Shoreline	Zone 2 Navigational Channel	Zone 3 Main Navigational Channel Upstream	Zone 4 Main Navigational Channel Downstream	Zone 5 Pier S1 to Surrey Shoreline			

Open to All Marine Traffic Open with restricted manageability due to construction activities Closed due to construction activity

Contact the Project



24/7 Phone Line 1-844-815-6149



Project Information pattullobridgereplacement.ca pattullobridgeproject@gov.bc.ca



Marine Channels

74 General Info16 Marine Emergency

06 Marine Contractor

69 Tugs and Crews