MCTS Western NAVWARN Issuing Desk

Website: nis.ccg-gcc.gc.ca

Phone: 250-627-3070

Email: <u>NAVWARN.MCTSPrinceRupert@innav.gc.ca</u>

Navigational Warning Request

Organization Name and Contact Number: Fraser River Pile and Dredge (GP) Inc.

Site Name and Contact Number:

FRPD – Jamie Longmuir – Superintendent – <u>jlongmuir@frpd.com</u> – 604-841-5880
FRPD – Ken Shulz – Superintendent – <u>kschulz@frpd.com</u> – 604-209-1104
FRPD – Justin Pilgrim – Project Manager – <u>jpilgrim@frpd.com</u> – 604-818-8946
FRPD – Ryan Pilgrim – Dredging Superintendent – <u>rpilgrim@frpd.com</u> – 604-374-6321
FRPD – Mike Logan – Senior Project Manager – <u>mlogan@frpd.com</u> – 604-617-1541
FRPD – Jordan Carriere – Health and Safety Manager – <u>jcarriere@frpd.com</u> – 779-887-3740
FRPD – Stephen Arogundade – Project Manager – sarogundade@frpd.com – 778-554-2660

Start Date and Time: August 2, 2022 – 06:00 **End Date and Time**: August 7, 2022 – 24:00 (Weekly issuance) *Or amended due to change in work activities*

Location of Activity:

Fraser River upstream of the New Westminster Rail Bridge approximate Latitude 49 12' 34", Longitude 122 53' 48". North Bank and N1.

Brief Description of Work:

North Bank Scour Protection Installation - Phase 1A Placement

Marine Derrick and rock barges will be positioned near the shore during the placement activities.

Hours of Operation:

Monday to Saturday, 20 Hours per Shift - 0700 to 03:30

Vessels on Site:

GE6 Marine Derrick

Various material barges required to undertake the scope of works, including but not limited to:

• FRPD #12, PT106, FRPD #7, FRPD #6

VHF Channel Monitored:

VHF channels to be monitored include:

- Channel 16 for the Canadian Coast Guard **Emergency**
- Channel 74 for marine traffic in the Fraser River.
- Channel 69 FRPD Crew(s) Working Channel
- Channel 71 Alternate FRPD Crew Working Channel

Special Requests or Additional Information:

Reference is made to the attached staging drawing for anticipated works from Aug 2 to Aug 7, 2022.

No restriction to the main navigation channels (Downstream, Upstream or Auxiliary) expected. Works will occur close to the auxiliary channel.

NAV tug assist will be available during in-river working hours.

Temporary Special Operating Procedures to be followed by Marine Traffic and Mariners.

Temporary Special Operating Procedures (TSOP's)	Notice (minutes) 60	Communications Master Call Bridge Tender	Communication Sequencing and VHF Channels Refer to Communications Flow Chart		
Pre-Call					
			 VHF Channel 74 General Information 		
			 VHF Working Channel 69 (Marine Contractor Marine Flagger) 		
			 VHF Channel 16 Emergency Channel 		
ETA Call	20	Master Call Bridge Tender	Refer to Communications Flow		
			Chart		
			VHF Channel 74 General Information		
			 VHF Working Channel 69 (Marine Contractor Marine Flagger) 		
			 VHF Channel 16 Emergency Channel 		

Reference made to the email sent to the NAVWARN group on 19 August 2021 regarding Catherwood Tug assist.

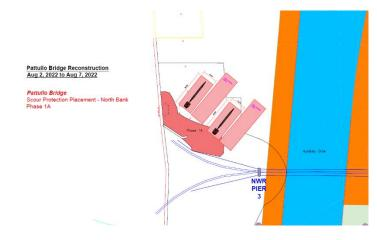




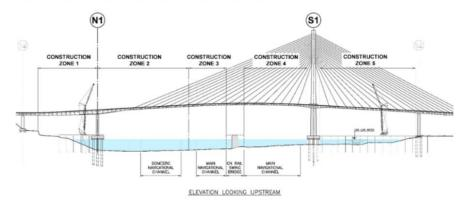


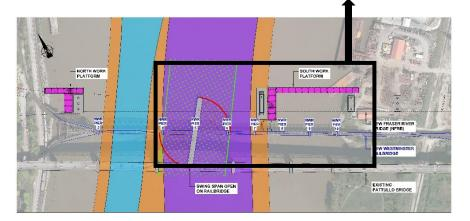
NAVWARN – August 2-7, 2022

CONSTRUCTION ACTIVITIES PLANNED:



NAVIGATIONAL RESTRICTIONS:





Marine Construction Weekly Update								
Period of August 2-7 2022	Zone 1 Pier N1 to New Westminster Shoreline	Zone 2 Navigational Channel	Zone 3 Main Navigational Channel Upstream	Zone 4 Main Navigational Channel Downstream	Zone 5 Pier S1 to Surrey Shoreline			

Open to All Marine Traffic

Open with restricted manageability due to construction activities Closed due to construction activity

Contact the Project



24/7 Phone Line 1-844-815-6149



Project Information pattullobridgereplacement.ca pattullobridgeproject@gov.bc.ca



Marine Channels

74 General Info16 Marine Emergency

06 Marine Contractor

69 Tugs and Crews