MCTS Western NAVWARN Issuing Desk

Website: nis.ccg-gcc.gc.ca

Phone: 250-627-3070

Email: NAVWARN.MCTSPrinceRupert@innav.gc.ca

Navigational Warning Request

Organization Name and Contact Number: Fraser River Pile and Dredge (GP) Inc.

Site Name and Contact Number:

FRPD – Jamie Longmuir – Superintendent – <u>jlongmuir@frpd.com</u> – 604-841-5880

FRPD – Ryan Pilgrim – Superintendent – <u>rpilgrim@frpd.com</u> – 604-374-6321 (DAY)

FRPD – Shane Steele – Superintendent – <u>ssteele@frpd.com</u> – 778-789-8454 (NIGHT)

FRPD – Raveen Kang – Senior Project Manager – <u>rkang@frpd.com</u> – 604-619-8221

FRPD – Mike Logan – Senior Project Manager – mlogan@frpd.com – 604-617-1541

FRPD – Joe Lagos – Health and Safety Coordinator – ilagos@frpd.com – 778-873-6725

Start Date and Time: September 7, 2021 – 00:01

End Date and Time: September 14, 2021 – 24:00 (Weekly issuance) Or amended due to change in work

activities.

Location of Activity:

Fraser River upstream of the New Westminster Rail Bridge approximate Latitude 49 12' 30", Longitude 122 53' 32". S1 Pier of the New Pattullo Bridge

Brief Description of Work:

Pier S1 Pile Install Works

Temporary access trestle construction from shore outward.

Hours of Operation:

24 Hours per day – 7 days per week.

Vessels on Site:

FRPD McKenzie Derrick – 123' x 48' x 8' – Trestle Construction (Scour touch-up works as required)

FRPD D. Reid Derrick – Pier S1 Pile Install Scope

FRPD Think-Big Derrick

FRPD GE 5 Derrick – S1 Salvage Recon

Various material barges required to undertake the scope of works, including but not limited to:

- o FRPD #5 Barge Falsework
- o FRPD #17 Barge
- o FRPD Rupert Barge
- Ocean Barges (Trader, Carrier, Hauler, Delta King) Pipe

VHF Channel Monitored:

VHF channels to be monitored include:

- Channel 16 for the Canadian Coast Guard Emergency
- Channel 74 for marine traffic in the Fraser River.
- Channel 69 FRPD Crew(s) Working Channel
- Channel 71 Alternate FRPD Crew Working Channel

Special Requests or Additional Information:

Reference is made to the attached staging drawing for works form Sept 7 to Sept 14, 2021.

No restriction to the main navigation channels (Downstream, Upstream or Auxiliary) expected. If additional work is required at CN New Westminster Rail Bridge Piers 4 and 5, an amended NAVWARN will be issued.

Temporary Special Operating Procedures to be followed by Marine Traffic and Mariners.

| Temporary Special Operating Procedures (TSOP's) | Notice (minutes) | Communications | Communication Sequencing and VHF Channels Refer to Communications Flow Chart VHF Channel 74 General Information VHF Working Channel 69 (Marine Contractor Marine Flagger) | | | |
|---|---------------------|------------------------------|---|--|--|--|
| Pre-Call | 60 | Master Call Bridge Tender | | | | |
| | | | VHF Channel 16 Emergency Channel | | | |
| ETA Call | 20 | Master Call Bridge Tender | Refer to Communications Flow Chart | | | |
| | | | VHF Channel 74 General Information | | | |
| | | | VHF Working Channel 69 (Marine Contractor Marine Flagger) | | | |
| | | | VHF Channel 16 Emergency Channel | | | |

Reference made to the email sent to the NAVWARN group on August 19, 2021 regarding Catherwood Tug assist.

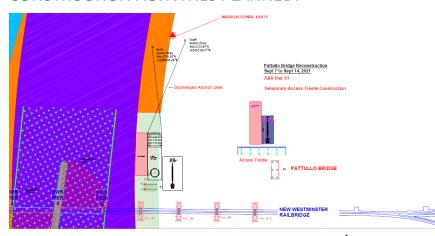


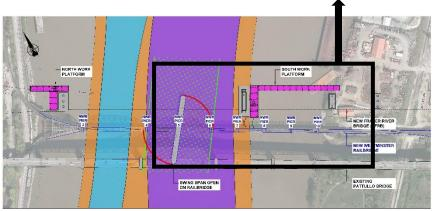




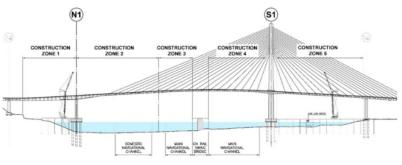
NAVWARN – September 7-14, 2021

CONSTRUCTION ACTIVITIES PLANNED:





NAVIGATIONAL RESTRICTIONS:



ELEVATION LOOKING UPSTREAM

| Marine Construction Weekly Update | | | | | | | | | | | | | |
|-----------------------------------|--|--------|-----------------------------------|--------|---|--------|--|--------|--|--------|--|--|--|
| Week of September 7-14, 2021 | Zone 1 Pier N1 to New Westminster Shoreline | | Zone 2 Navigational Channel | | Zone 3 Main Navigational Channel Upstream | | Zone 4 Main Navigational Channel Downstream | | Zone 5 Pier S1 to New Westminster Shoreline | | | | |
| Day | Time | Status | Time | Status | Time | Status | Time | Status | Time | Status | | | |
| Tuesday, September 7 | 24hr | | 24hr | | 24hr | | 24hr | | 24hr | | | | |
| Wednesday, September 8 | 24hr | | 24hr | | 24hr | | 24hr | | 24hr | | | | |
| Thursday, September 9 | 24hr | | 24hr | | 24hr | | 24hr | | 24hr | | | | |
| Friday, September 10 | 24hr | | 24hr | | 24hr | | 24hr | | 24hr | | | | |
| Saturday, September 11 | 24hr | | 24hr | | 24hr | | 24hr | | 24hr | | | | |
| Sunday, September 12 | 24hr | | 24hr | | 24hr | | 24hr | | 24hr | | | | |
| Monday, September 13 | 24hr | | 24hr | | 24hr | | 24hr | | 24hr | | | | |
| Tuesday, September 14 | 24hr | | 24hr | | 24hr | | 24hr | | 24hr | | | | |

Open to All Marine Traffic

Open with restricted manageability due to construction activities Closed due to construction activity

Contact the Project



24/7 Phone Line 1-844-815-6149



Project Informationpattullobridgereplacement.ca
pattullobridgeproject@gov.bc.ca



Marine Channels

74 General Info

16 Marine Emergency

06 Marine Contractor

9 Tugs and Crews