MCTS Western NAVWARN Issuing Desk

Website: nis.ccg-gcc.gc.ca

Phone: 250-627-3070

Email: <u>NAVWARN.MCTSPrinceRupert@innav.gc.ca</u>

Navigational Warning Request

Organization Name and Contact Number: Fraser River Pile and Dredge (GP) Inc.

Site Name and Contact Number:

FRPD – Jamie Longmuir – Superintendent – <u>jlongmuir@frpd.com</u> – 604-839-5880 FRPD – Shane Steele – Superintendent – <u>ssteele@frpd.com</u> – 778-789-8454 FRPD – Raveen Kang – Senior Project Manager – <u>rkang@frpd.com</u> – 604-619-8221 FRPD – Mike Logan – Senior Project Manager – <u>mlogan@frpd.com</u> – 604-617-1541 FRPD – Joe Lagos – Health and Safety Coordinator – <u>jlagos@frpd.com</u> – 778-873-6725

Start Date and Time: March 1, 2021 (12:01 a.m.) End Date and Time: June 2021

Location of Activity:

Fraser River upstream of the New Westminster Rail Bridge approximate Latitude 49 12' 30", Longitude 122 53' 32". S1 Pier of the new Fraser River bridge.

Brief Description of Work:

No Works. S1 piles partially installed at the in-river working window closure.

P1 - 49°12'28.58306"N; 122°53'33.37670"W P4 - 49°12'28.76294"N; 122°53'33.22971"W P7 - 49°12'28.94279"N; 122°53'33.08278"W

Works to recommence in Summer 2021.

Storage barges may be moored at the Project site along the tie-up piles. Crew access float to remain.

Hours of Operation:

N/A

Vessels on Site:

Storage barges may be moored alongside the tie-up piles.

VHF Channel Monitored:

Mariners to monitor normal channels for the specific area of the river.

Special Requests or Additional Information:

Reference is made to the attached staging drawing showing the location of P1, P4 and P7 in relation to other infrastructure and navigation channels.

Tug support will not be available following the in-water working window closure.

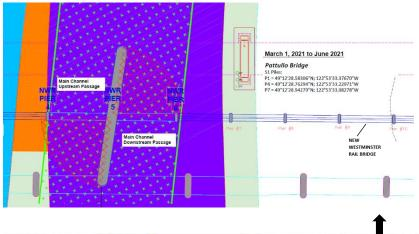




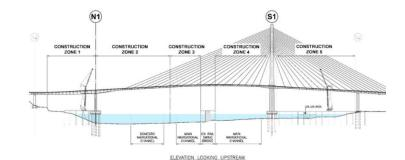


NAVWARN – March 1, 2021

CONSTRUCTION ACTIVITIES PLANNED:



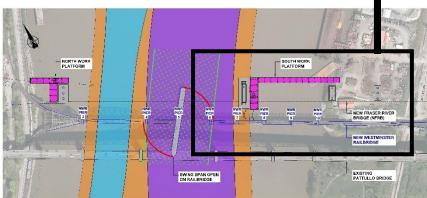
NAVIGATIONAL RESTRICTIONS:



Marine Construction Weekly Update

	Warne construction weekly opuate										
	Week of March 1-7, 2021	Zone 1 Pier N1 to New Westminster Shoreline		Zone 2 Navigational Channel		Zone 3 Main Navigational Channel Upstream		Zone 4 Main Navigational Channel Downstream		Zone 5 Pier S1 to New Westminster Shoreline	
a constant	Day	Time	Status	Time	Status	Time	Status	Time	Status	Time	Status
B To All	Monday, March 1	24hr		24hr		24hr		24hr		24hr	
	Tuesday, March 2	24hr		24hr		24hr		24hr		24hr	
101 28 28 28 11-2	Wednesday, March 3	24hr		24hr		24hr		24hr		24hr	
	Thursday, March 4	24hr		24hr		24hr		24hr		24hr	
	Friday, March 5	24hr		24hr		24hr		24hr		24hr	
EW FRASER RIVER RIDGE (NFRB)	Saturday, March 6	24hr		24hr		24hr		24hr		24hr	
	Sunday, March 7	24hr		24hr		24hr		24hr		24hr	
EW WESTMINSTER AILBRIDGE											

Open to All Marine Traffic . Open with restricted manageability due to construction activities Closed due to construction activity



Contact the Project



24/7 Phone Line 1-844-815-6149



Project Information pattullobridgereplacement.ca pattullobridgeproject@gov.bc.ca



Marine Channels

74 General Info 16 Marine Emergency

06 Marine Contractor

69 **Tugs and Crews**